

#### Guidebook

# Society of Economic Geologists Foundation, Inc. Student-Dedicated Field Course – Ore Deposits of Northern Chile

January 5-13, 2007

William X. Chávez, Jr. 1

Erich U. Petersen<sup>2</sup>

<sup>1</sup>New Mexico School of Mines, Socorro, NM, <sup>2</sup>College of Mines & Earth Sciences, University of Utah, Salt Lake City, UT



#### Welcome

Welcome to the inaugural SEG Field Trip Course – Ore Deposits of Northern Chile running January 5 to 13, 2007.

The field trip course is organized and co-lead by Drs. William X. Chavez, Jr. (New Mexico Tech) and Erich U. Petersen (University of Utah).

We will visit a variety of copper deposits in the Antofagasta and Calama area. We begin with the Lomas Bayas porphyry Cu-Mo system on Saturday and travel on to Calama. On Sunday we will visit the Quetena Cu-breccia system. Early Monday we will vist El Abra, a copper oxide/porphyry Cu-Mo system. The office and milling complex lies at an elevation of 3,000 masl but the mine is located at 4,400 masl. The Radomiro Tomic copper oxide/porphyry system is closely associated with the Chuquicamata system. Spence, which we will visit on Wednesday, is one of the newest deposits to come into production. El Tesoro represents an exotic copper system and is near the Sierra Gorda tourmaline breccia Cu-Mo systems. We will wrap up on Friday with a visit to Zaldivar which lies "across the highway" from the giant Escondida system.

The course starts in Antofagasta where most of the course participants will be staying at the Costa Marfil Hotel in downtown Antofagasta. We will begin with an orientation meeting at 7:00 PM at the El Tatio Hotel. Travel is by chartered bus.

Entrance to the mine sites can be quite burocratic; please be patient. At the mines we will receive safety training, a geological/engineering presentation, and a high elevation mines a brief medical checkup (pulse, pressure, oxygen). Following the presentations we will enter the mine. We will ask, but in general, participants can take pictures and collect samples. Everyone is responsible for their own samples (be aware of weight limits if you plan to take samples back with you). Weight limits are much lower on Chilean air routes than on international routes!!

## **Participants**

1.	Regina Monika <b>Baumgartner</b> Bendezú Juarez	Univ. of Geneva	Regina.Baumgartner@ terre.unige.ch
2.	Todd Andrew Bonsall	Iowa State Univ.	tbonsall@iastate.edu
3.	Romina Caba	Univ. Nacional Salta	romanequita22@ hotmail.com.ar
4.	Thomas <b>Eggers</b> H.	Univ. Concepción	teggers@udec.cl
5.	Gabriel James Graf	New Mexico Tech	ggraf@nmt.edu
6.	Pablo José <b>Iradi</b>	Univ. Nacional Salta	pabloiradi@yahoo.com.ar
7.	Constanza Helena <b>Jara</b> Barra	Univ. Concepción	constanzajara@udec.cl
8.	Diana <b>Kuiper</b>	Univ. Ottawa	dkuip096@uottawa.ca
9.	Edward Peter Lewis	Univ. Leicester	epal1@le.ac.uk
10.	John Morkeh	New Mexico Tech	jmorkeh@nmt.edu
11.	Jean-Phillipe <b>Paiement</b>	Univ. Laval	jean-philippe.paiement.1@ ulaval.ca
12.	John Philip Porter	Univ. Utah	porter@earth.utah.edu
13.	Jean-Francois Ravenelle	INRS	jean-francois.ravenelle@ ete.inrs.ca
14.	David Andrew Shinkle	Univ. New Brunswick	david.shinkle@unb.ca
15.	Amy Lynn Shute	Lakehead Univ.	shuteamy@hotmail.com
16.	Jane G. Stammer	Colorado School Mines	jstammer@mines.edu
17.	Edgardo Guizado	RTZ	
18.	Pablo <b>Morelli</b>	RTZ	
19.	César Jesús Vilca Neira	Phelps Dodge	
20.	David Richard Lentz	Univ. New Brunswick	
21.	William X. Chávez, Jr.	New Mexico Tech	wxchavez@nmt.edu
22.	Erich U. Petersen	Univ. Utah	petersen@earth.utah.edu

# Society of Economic Geologists Foundation, Inc. Student-Dedicated Field Course – Ore Deposits of Northern Chile January 5–13, 2007

http://www.mines.utah.edu/pyrite/chile2006a/

Leaders: Dr. William X. Chávez, Jr.

New México School of Mines

Socorro, New México, U.S.A. 87801

wxchavez@nmt.edu

Dr. Erich U. Petersen University of Utah Salt Lake City, Utah eupeters@mines.utah.edu

Date	Itinerary	Overnight .
5 January Friday	Antofagasta , Chile : <b>7:00PM</b> – Meeting to discuss course itinerary and logistics, safety issues. Meet at Hotel El Tatio (56-55419-111)  Contact: hotelcostamarfil.yahoo.es (Sra. Erika Corrales Poblete)  Teléfono: 56-55-225569 (púbico) ó -283590 ó 269-361 (ofic	Hotel Costa Márfil Antofagasta
6 January Saturday	06:00AM Visit Lomas Bayas (Paleocene) porphyry Cu-Mo system; travel to Calama. Discuss porphyry systems and importance of regional structures in control of porphyry emplacement, timing.  Contact: Hotel El Loa, Abaroa 1617, Calama Teléfono: 56-55-341963 Hostería Calama (Lorena ó María Soledad) 56-55-341-511 or FAX: 56-55-342-033 or hcalama@tie.cl	Hostal El Loa Calama
7 January Sunday	<b>09:00AM</b> Visit <b>Quetena Cu breccia system</b> ; discuss "Toki Cluster" porphyry Cu-Mo deposits adjacent to Domeyko Fault Zone	Hostal El Loa Calama
8 January Monday	<b>07:00AM</b> - Visit <b>El Abra copper oxide/porphyry Cu-Mo system</b> ; discuss copper oxide zone genesis and supergene enrichment.	Hostal El Loa Calama
9 January Tuesday	<b>07:00AM</b> - Visit <b>Radomiro Tomic copper oxide/porphyry deposit</b> ; discuss Chuquicamata porphyry system; Oligocene Belt porphyries	Hostal El Loa Calama
10 January Wednesday	07:00AM - Visit El Tesoro exotic copper deposit and Sierra Gorda tourmaline breccia Mo-Cu systems; discuss exotic copper systems and metals mobility	Hostal El Loa Calama
11 January Thursday	<b>07:00AM</b> - Visit <b>Spence</b> ( <b>Paleocene</b> ) <b>Cu-Mo porphyry deposit</b> ; discuss Paleocene/Oligocene age porphyry "belts", review	Hostal Costa Marfil Antofagasta
12 January Friday	<b>05:30AM</b> - Visit <b>Zaldivar porphyry Cu-Mo system</b> and associated enrichment formation. Leached capping evaluation and the geochemistry of supergene oxidation processes; copper oxide genesis and preservation.	Hostal Costa Márfil Antofagasta
13 January Saturday	Course ends; participants return at their discretion	

#### **Logistics**

- ♦ Safety and Logistics Meeting: We will meet at the Hotel El Tatio (1000 Avenida Grecia; telephone: 56-55-419-111) at 7:00PM on Friday evening, 5<sup>th</sup> January.
- ♦ Our first night in Antofagasta will be at the **Hotel Costa Marfil**, Calle Arturo Prat 950. Telephone: 56-55- 283-590 or -269-361
- ♦ **ALL** participants **must** have a hardhat, reflective red or orange vest, and steel toe boots.
- ♦ ALL participants must bring a medical clearance form stating that they are apt for travel to elevations greater than 4000 meters.
- ♦ Water and Meals: Tap water is generally safe to use for personal hygiene; use bottled water for drinking. Foods are also usually safe, but mayonnaise should be avoided; "completos" should not be consumed under any circumstances unless a participant wishes to test the efficacy of their hepatitis vaccination.
- ♦ Arrival in Santiago via air: Some foreigners will have to pay the Reciprocity Fee before going through passport control (it is at the bottom of the stairway, to the left as you get to the bottom; it is CASH only, so be sure to have the appropriate amount (~US\$100 or so) in dollars or pesos or whatever. Be sure that you receive a receipt for your fee, and that it is stamped or stapled into your passport.
- ♦ Money Change: You may exchange money at any of the kiosks at the airport; you may also do so using ATM machines, which may offer better rates. You will need some money for some meals, laundry, incidentals, and trinkets.
- ◆ Lodging: Please stay with you assigned rooms; we have a budget for lodging, and can not accommodate additional rooms for students,; if you wish to change rooms, you must do amongst yourselves, although we will attempt to arrange rooms equitably.
- ♦ Photographs and sample collection: Although generally permitted, we always check with mine staff regarding photography; in some cases, we will need to register our cameras with the mine security, usually at the entrance gate. Samples may be collected everywhere, but care must be taken to avoid overweight charges if transporting samples by air!
- ♦ First Aid: We will carry a first aid kit during the course. Please report any injuries or concerns to field course leaders so that we might take appropriate action immediately. All mines have a "Policlínico" capable of rendering first aid and providing ambulance service if necessary.

### **Acknowledgements**

We wish to acknowledge the many individuals and organizations that made this field trip course possible. Major funding was provided by The Society of Economic Geologists Foundation, Inc. John Thoms and the organizing committee processed all the registration applications. Sue Courtney was coordinator of communications.

Erich U. Petersen
Department of Geology and Geophysics
The University of Utah
135 S. 1460 E., Room 719
Salt Lake City, UT 84105
801-581-7238
Eupeter@mines.utah.edu
http://www.mines.utah.edu/pyrite

William X. Chavez, Jr.
Minerals & Environmental Engineering
Department
New Mexico School of Mines
Socorro, NM 87801
505-835-5252
wxchavez@nmt.edu

# Minerals Commonly Found in the Oxide Zone of Copper Deposits

Alunite I	$KAl_3(SO_4)_2(OH)_6$
Antlerite	$Cu_3SO_4(OH)_4$
Atacamite (paraatacamite, botallackite) (	$Cu_2Cl(OH)_3$
Bonattite	CuSO <sub>4</sub> .3H <sub>2</sub> O
Brochanite	$Cu_4SO_4(OH)_6$
Ceruleite	$Cu_2Al_7(AsO_4)_4(OH)_{13}.12H_2O$
Chalcanthite	CuSO <sub>4</sub> .5H <sub>2</sub> O
Chalcosiderite (compare to tourquoise)	CuFe6(PO4)4(OH)8.4H2O
Chenevixite	$Cu_2Fe_2(AsO_4)_2(OH4.H_2O$
	Cu(Fe,Mn)O <sub>x</sub> -SiO <sub>2</sub> -H <sub>2</sub> O, with opper content varying from 20-40 wt % Cu
CopiapiteF	$\text{Fe}_5(\text{SO}_4)_6(\text{OH})_2.20\text{H}_2\text{O}$
Coquimbite F	$Fe_2(SO_4)_3.9H_2O$
Goethitea	a-FeOOH
Jarosite (	$(K,Na)Al_3(SO_4)_2(OH)_6$
Kröhnkite	$Na_2Cu(SO_4)_2.2H_2O$
Levandulite	NaCaCu <sub>5</sub> (AsO <sub>4</sub> ) <sub>4</sub> Cl.5H <sub>2</sub> O
Libethinite	$Cu_2PO_4(OH)$
Paramelanconite	Cu <sub>4</sub> O <sub>3</sub> (see tenorite (CuO) and uprite (Cu <sub>2</sub> O)
Poitevinite (	$(Cu,Fe,Zn)SO_4.H_2O$
Posnjakite	$Cu_4SO_4(OH)_6.H_2O$
Pseudomalachite	$Cu_5(PO_4)_2(OH)_4$
Scorodite F	FeASO <sub>4</sub> .2H <sub>2</sub> O
Turquoise	CuAl6(PO4)4(OH)8.4H2O
Voltaite	$K_2Fe_8Al(SO_4)_{12}.18H_2O$
Wroewolfeite (Langite)	$Cu_4SO_4(OH)_6.2H_2O$

#### **Some Common Mineral Formulas**

Dumortierite......  $Al_7O_3(BO_3)(SiO_4)_3$ 

Tourmaline......(Na,Ca)(Li,Mg,Al)(Al,Fe,Mn) $_6$ (BO $_3$ ) $_3$ (Si $_6$ O $_{18}$ )(OH) $_4$ 

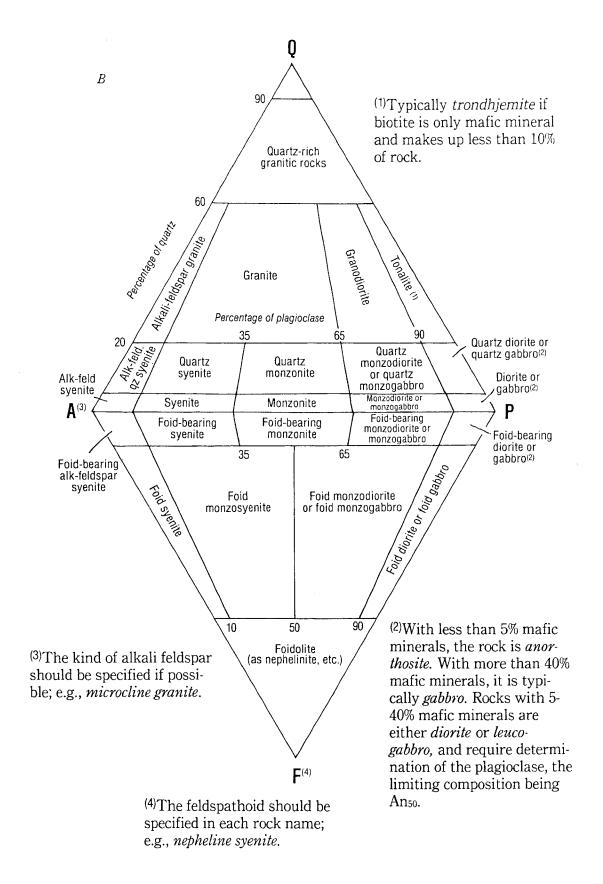
Bornite ...... Cu<sub>5</sub>FeS<sub>4</sub>

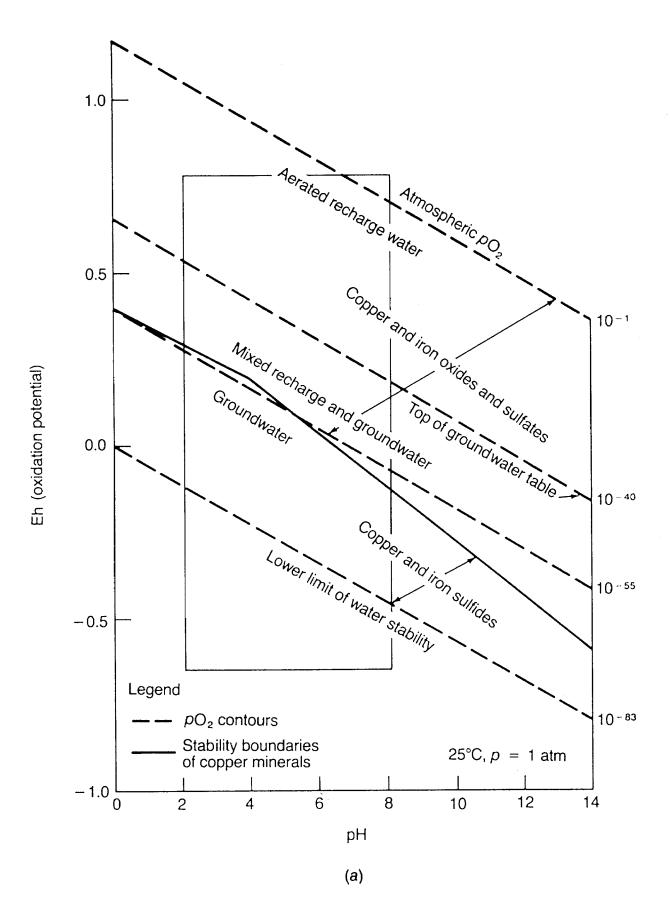
Chalcopyrite......CuFeS<sub>2</sub>

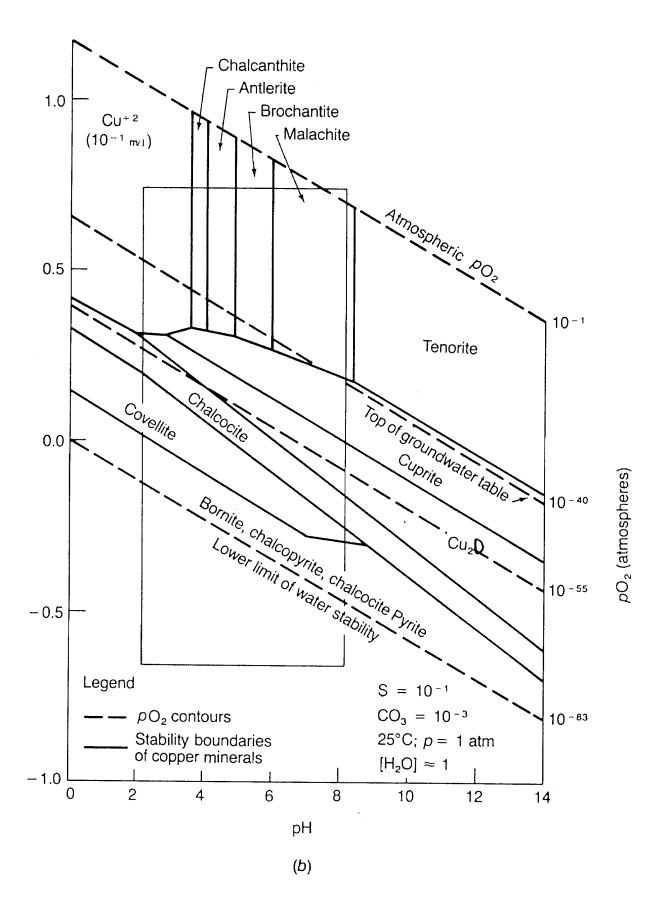
Chalcocite ...... Cu<sub>2</sub>S

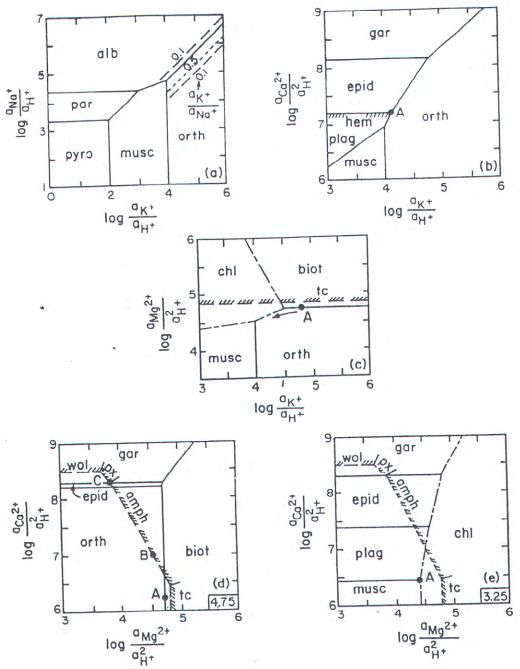
Cuprite ...... Cu<sub>2</sub>O

Tenorite......CuO









Activity-activity diagrams showing stabilities of silicate minerals at 350°C, 500 bars pressure, and quartz saturation. Aluminum conserved among solids. Diagrams calculated using thermodynamic data given by Helgeson et al. (1978), except where noted. Alkali cation: hydrogen pairs include the following: (a)  $a(K^*)/a(H^*)$  vs.  $a(Na^*)/a(H^*)$ ; dashed lines show  $a(K^*)/a(Na^*)$  of solution; the short-dashed line should be labeled 1.0. (b)  $a(K^*)/a(H^*)$  vs.  $a(Ca^{*3})/a^2(H^*)$ ; solid solution effects as described for Figure 22d; hematite saturation occurs at the epidote-plagioclase boundary (see text and Fig. 22d explanation). (c)  $a(K^*)/a(H^*)$  vs.  $a(Mg^{3^*})/a^2(H^*)$ ; chlorite stability field is schematic based on compatability with K-feldspar at 350°C. as discussed in text; dashed line shows take saturation. Biotite:  $K(Mg_{9.68}Fe_{2.38}^{*3}Fe_{$ 

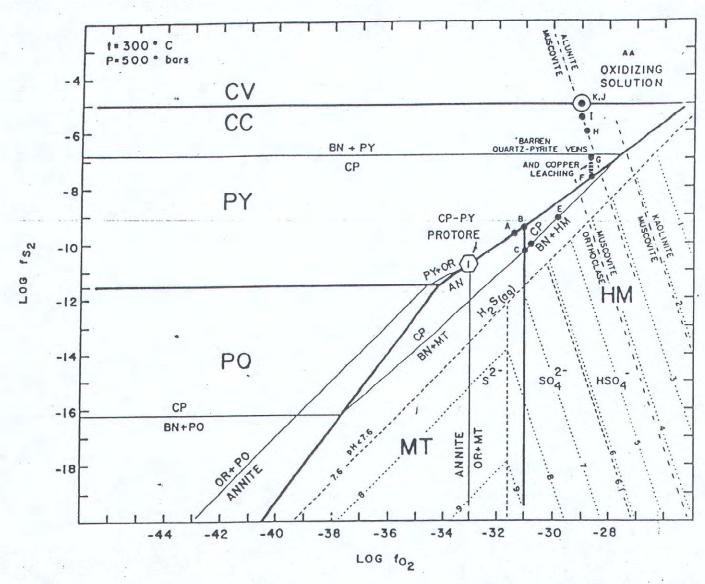


Figure 34. Isothermal isobaric fugacity diagram showing the stability fields of covellite (CV), chalcocite (CC), pyrite (PY), pyrhotite (PO), magnetite (MT), and hematite (HM). Chalcopyrite field is surrounded by bornite plus an additional sulfide. Annite stability field is surrounded by orthoclase plus sulfides and oxides. Position of potassium-silicate protore at Butte, Montana is given at 1. Position of advanced argillic alteration assemblage and Main Stage oxidizing fluid is at the intersection of CV-CC phase boundary and that of alunite-muscovite. From Brimhall (1980) and Brimhall and Ghiorso (1983).

#### Iron Oxide Characterization Chart

The identification of iron oxides is critical in the interpretation of leached capping and gossan protolith mineralogy. By collecting iron oxide "smudges" from various geochemical environments, one can characterize the geochemical setting of weathering-related oxidation; this, in turn, permits one to interpret the potential for metals mobility attributable to supergene oxidation and transport.

Use the squares below for iron oxide smudges derived from leached outcrops and drill hole intervals, comparing the field smudges to those of the standard iron oxides shown. Note that the standard smudges are derived from leached capping environments, and represent XRD-analysed end-member iron oxides. Mixtures of red hematite, goethite, and jarosite will produce the gradational colors as shown in the standard box. Remember that the *complete* oxidation of one mole of pyrite will produce four moles of protons ( $H^+$ ), and that the oxidation of other sulfides will always result in lesser total acid production because of the important ferrolysis of  $Fe^{+++}$ . Also, all geochemical roads lead to goethite as a stable iron oxide, although dehydration of goethite produces red hematite as an end product.

Hematite	Goethite	Jarosite

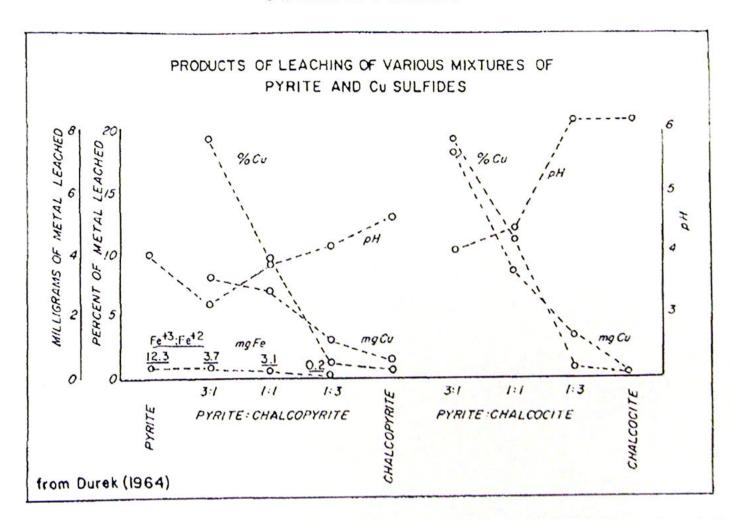


Figure 4. Copper solubility diagram for mixtures of various proportions of chalcopyrite and pyrite (left) and chalcocite and pyrite (right). Values

across the bottom of the left side of the figure are ferrous-ferric ra determined in leach solutions. Redrafted from Durck (1964).

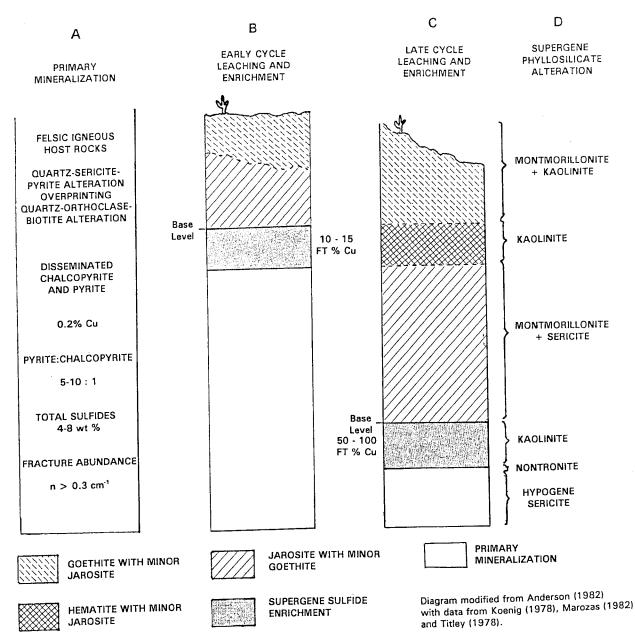


Figure 1. Generalized vertical sections showing relevant characteristics of: (A) a hypogene profile through quartz-sericite-pyrite altered felsic igneous rocks; (B) early stage weathering and development of early cycle enrichment; and (C) late cycle enrichment. Column D shows locations of principal phyllosilicate alteration phases across the profiles. Profiles B and C show the

position of early and late supergene blankets with weathering of Data are generalized from the authors' observations, mineralogic Koenig (1980), a study at North San Xavier deposit, and the Marozas (1982) at Silver Bell. No specific vertical scale is implied. files may range from 50 meters to several hundreds of meters in this

#### **Useful References**

- Titley, S.R., Ed., 1982, Advances in Geology of the Porphyry Copper Deposits, Southwestern North America. University of Arizona Press, Tucson, AZ, 560 p.
- Titley, S.R. and Hicks, C.L., Eds., 1966, Geology of the Porphyry Copper Deposits, Southwestern North America, University of Arizona Press, Tucson, AZ, 287 p.
- Compton, R.R., 1985, Geology in the Field. John Wiley and Sons, New York, 398 p.
- Pierce, F.W and Bolm, J.G., Eds., 1995, Porphyry Copper Deposits of the American Cordillera. Arizona Geological Society Digest 20, 656 p.
- Chávez, W.X., Jr., 2000, Supergene Oxidation of Copper Deposits: Zoning and Distribution of Copper Oxide Minerals. SEG Newsletter No. 41, April 2000.